# FLIGHT TEST SAFETY WORKSHOP

# Situation Awareness and Highly Integrated Avionics Systems

Presented to: Flight Test Safety Workshop

By: Jim Richmond
Aircraft Certification Service
Flight Program Manager

Date: April 29, 2009











### Significant changes in Avionics

### Three areas of change

- -GPS navigation
- -System integration
- -Pathway presentation











### **Systems Integration**

-Flat panels doing everything

Attitude

Airspeed

**Altimeter** 

Heading

**Fuel** 

Nav/Com

Clock

**Engine gages** 

**Temperature** 

Other

### Integrated Avionics Suppliers

### **Partial list**

Aspen
Blue Mountain
Garmin
IS&S
NARCO
Rockwell Collins
Shadin

Avidyne
Chelton
Honeywell
L-3
OP Tech
Sagem

Tru Trak

Becker
Dynon
Insight Instruments
Lowrance
Panasonic
Sandel
Universal


### Aspen













## Avidyne





# Blue Mountain (for Experimental Category Aircraft)





### Dynon



### s this the Ultimate Panel?







### Garmin G1000 Displays




### Pathways in the sky.

Rectangular pathway "windows" spaced no more than 1,000 meters apart help pilots visualize and follow their intended route of flight. Guidelines in each comer of the pathway windows point in the direction of the active flight plan leg.



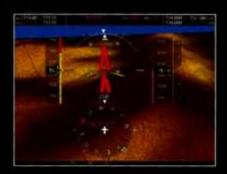
### Identify that runway.

When flying into an unfamiliar airport, SVT helps simplify the approach. Airports are shown with identifer signs. And runway surfaces, numbers and thresholds are clearly depicted in 3-D. Also, the destination runway in your active flight plan is outlined in white — just so there's no confusion.



### Seeing red?

Terrain alerting with Garmin SVT is totally unambiguous. Potential terrain conflict areas are indicated by a color overlay on the topography. Amber for caution, Red for WARNING.



### Persistence pays off.

Inadvertent entry into an unusual attitude situation can be tough on pilots and airplanes. But with Garmin SVT, a "persistent" strip of color on the display shows "which way the ground or sky went" — to aid in orientation and recovery.



### Watch for oncoming traffic.

Using familiar TCAS symbology in a three-dimensional format Garmin SVT makes it easier to spot moving traffic. You can see if they're above or below your altitude. And as intruders get closer, the symbols get larger.



### Obstacle alerting.

When visibility is low, it's reassuring to have Garmin's Towers and Obstacles database looking out for non-terrain structura hazards. Color-coded 3-D symbols are depicted on SVT if the highest point is within 1,000 feet vertically of the aircraft.

### Honeywell APEX



### L-3 Smartdeck





### **Rockwell Collins**



### Sagem



### Sandel









### **Bendix-King**







### So the Real Question Is

- The new integrated cockpits improve situational awareness and, therefore, improve safety......
- But can the pilot effectively cope with the new avionics in all situations?

# FLIGHT TEST SAFETY WORKSHOP

# Situation Awareness and Highly Integrated Avionics Systems

Presented to: Flight Test Safety Workshop

By: Jim Richmond
Aircraft Certification Service
Flight Program Manager

Date: April 29, 2009

